DA TORONTO

STAFF REPORT ACTION REQUIRED

200 St. Clair Ave W - Official Plan Amendment and Zoning Amendment Applications - Preliminary Report

Date:	December 15, 2014
То:	Toronto and East York Community Council
From:	Director, Community Planning, Toronto and East York District
Wards:	Ward 22 – St. Paul's
Reference Number:	14 200553 STE 22 OZ

SUMMARY

This application proposes to amend the Official Plan and Zoning By-law to permit a 15storey building containing 130 residential units at 200 St. Clair Avenue West.

This report provides preliminary information on the application and seeks Community Council's direction on further processing of the application and on the community consultation process.

The application is not acceptable in its current form and constitutes overdevelopment. It

does not meet existing or amended policies of the Official Plan for this segment of St. Clair Avenue West. The proposal needs to be revised to address issues including its impacts on the adjacent *Neighbourhood*, the St. Clair Avenue streetscape, and Glenn Gould Park.

The next step is to hold a community consultation meeting, to enable the public to provide input on the application and ask questions of City staff and the applicant.

The Final Report is targeted for the second quarter of 2015. This target date assumes the applicant will provide all required information in a timely manner.



RECOMMENDATIONS

The City Planning Division recommends that:

- 1. Staff be directed to schedule a community consultation meeting for the lands at 200 St. Clair Avenue West together with the Ward Councillor.
- 2. Notice for the community consultation meeting be given to landowners and residents within 120 metres of the site.
- 3. Notice for the public meeting under the Planning Act be given according to the regulations of the Planning Act.

Financial Impact

The recommendations in this report have no financial impact.

DECISION HISTORY

On May 6, 2014 City Council directed Planning staff to conduct a review of Area Specific Policy No. 221 of the Official Plan, and to report to the Toronto and East York Community Council in 2014 providing recommended amendments with respect to height and built form, as well as community benefits under Section 37.

On August 12, 2014 Toronto and East York Community Council commenced the statutory public meeting on proposed amendments to Area Specific Policy No. 221. It adjourned the statutory public meeting and consideration of the Final Report from the Director, Community Planning, Toronto and East York District dated July 15, 2014 "St. Clair Avenue West – Review of Area Specific Policy No. 221 – Official Plan Amendment – Final Report" to its meeting on December 4, 2014.

On December 4, 2014 Toronto and East York Community Council continued the statutory public meeting on amendments to Policy No. 221 and considered both the Final Report from the Director, Community Planning, Toronto and East York District dated July 15, 2014 and a Supplementary Report dated November 18, 2014 "St. Clair Avenue West – Review of Area Specific Policy No. 221 – Official Plan Amendment – Supplementary Report" recommending approval of revised amendments. The Community Council recommended to City Council that Area Specific Policy No. 221 be amended as recommended in the Supplementary Report dated November 18, 2014.

On December 11, 2014 City Council adopted the amendment to Area Specific Policy No. 221 as recommended by Community Council.

Pre-Application Consultation

A pre-application consultation meeting was not held with the applicant to discuss complete application submission requirements.

ISSUE BACKGROUND

Proposal

The applicant proposes to demolish the existing 4-storey medical office building located on the site and replace it with a new residential building. The proposed building has a maximum height of 15 storeys (46.7 metres plus 5.5 metre mechanical penthouse) for the tower portion of the building.

Along the St. Clair Avenue West frontage, the western portion of the building is 8 storeys in height with a 1.7 metre stepback at the 7th floor, while the 15-storey tower portion on the east side of the building has a 1.5 metre stepback at the 14th floor. At the rear of the building there is an 8 metre stepback on the 4th floor and a 2.7 metre stepback on the 5th floor for the entire width of the building. The 15-storey tower portion of the building has a 1.5 metre stepback at the rear on the 14th floor. On the western 8-storey portion of the building there are additional rear stepbacks at the 6th, 7th, and 8th floors.

On the Forest Hill Road frontage, the building has a 1.7 metre stepback at the 7th floor. On the east site, abutting Glen Gould Park, the building rises straight up 13 storeys (39.7 metres) with a 1.5 metre stepback at the 14^{th} floor.

The building is set back 1.2 metres from the rear lot line abutting the low-rise residential neighbourhood to the north, 1.5 metres on the east side abutting the public park, 3 metres on the west side by Forest Hill Road, and 0.2 metres on St. Clair Avenue West. The proposed Floor Space Index is 6.68.

The proposed development consists of 13,100 square metres of residential gross floor area, containing 130 residential units. There is a proposed unit mix of 46 one-bedroom units, and 84 two-bedroom units (including 10 townhouse units). The residential entry will be located on the Forest Hill Road frontage on the west side. The proposal has 588 square metres of indoor and 198 square metres of outdoor amenity space, on the 2^{nd} , 3^{rd} , and 9^{th} floors of the building.

A total of 152 residential parking spaces are proposed in a 3-level underground parking garage, comprised of 139 residential parking spaces and 13 visitor spaces. A Type G loading space has been provided. The parking garage and loading space will be accessed from a vehicular driveway on Forest Hill Road. A total of 131 bicycle parking spaces will be provided, including 14 visitor spaces.

The Site Plan and Elevations are included in Attachments 1-5. Additional project information is included in Attachment 9 of this report (Application Data Sheet).

Site and Surrounding Area

The site fronts onto St. Clair Avenue West. It is rectilinear and approximately 1,961 square metres in size. The site frontages on St. Clair Avenue West and Forest Hill Road are approximately 52.7 metres and 36.8 metres respectively. The site is currently occupied by a 4-storey medical office building.

The following uses abut the site:

North:	2-3 storey low-rise detached houses within a <i>Neighbourhoods</i> designated area.
South:	The single storey First Unitarian Church is located on the south side of St. Clair Avenue West immediately across from the site. To the west of the church are a number of 3-storey detached house-form buildings. On the southwest corner of St. Clair Avenue West and Avenue Road is a 19-storey residential building stepping down to 6 storeys to the west along St. Clair Avenue West.
East:	Immediately to the east of the site is Glen Gould Park. To the northeast is a 13-storey residential building fronting onto Avenue Road.

West: 2-3 storey house form buildings used as medical offices.

Provincial Policy Statement and Provincial Plans

The Provincial Policy Statement (PPS) provides policy direction on matters of provincial interest related to land use planning and development. The PPS sets the policy foundation for regulating the development and use of land. The key objectives include: building strong communities; wise use and management of resources; and protecting public health and safety. City Council's planning decisions are required to be consistent with the PPS.

The PPS states, in Section 4.5, that the Official Plan is the most important vehicle for its implementation. Furthermore, Section 4.5 directs municipalities to provide clear, reasonable and attainable policies to protect provincial interests and direct development to suitable areas.

The Growth Plan for the Greater Golden Horseshoe provides a framework for managing growth in the Greater Golden Horseshoe including: directions for where and how to grow; the provision of infrastructure to support growth; and protecting natural systems and cultivating a culture of conservation. City Council's planning decisions are required to conform, or not conflict, with the Growth Plan.

Area Specific Policy No. 221 (as amended by City Council on December 11, 2014) is consistent with the PPS and implements Section 4.5. It also conforms with the Growth Plan by supporting compatible infill in a mid-rise apartment neighbourhood on the St.

Clair Avenue West surface transit corridor. Staff will review the proposed development proposal for consistency with the PPS and for conformity with the Growth Plan for the Greater Golden Horseshoe.

Official Plan

The site is designated *Apartment Neighbourhoods* on Map 17- Land Use Plan of the City's Official Plan. *Apartment Neighbourhoods* are made up of apartment buildings and parks, local institutions, cultural and recreational facilities and small-scale retail, service and office uses that serve the needs of area residents.

The Official Plan distinguishes *Apartment Neighbourhoods* from low-rise *Neighbourhoods* because a greater scale of buildings is permitted and different scalerelated criteria guide development. In addition, *Apartment Neighbourhoods* are stable areas of the City where significant growth is not anticipated. New development in *Apartment Neighbourhoods* is subject to criteria respecting: location; massing; transition to lower scale *Neighbourhoods* and areas of different development intensity; and minimizing shadow impacts, among others.

This segment of St. Clair Avenue West is not identified as an Avenue on Map 2 – Urban Structure of the Official Plan. The site is not within the area of the Yonge-St. Clair Secondary Plan.

Map 3 in the Official Plan shows that the anticipated Right-of-Way width of St. Clair Avenue West is 30 metres. This segment of St. Clair Avenue West is also identified as a Transit Priority Segment on Map 5, Surface Transit Priority Network.

Area Specific Policy No. 221

The site is subject to Site and Area Specific Official Plan Policy No. 221, which covers the area on St. Clair Avenue West from west of Avenue Road to west of Spadina Road. Area Specific Policy No. 221 was originally adopted by City Council in 2002. It established a height limit for buildings generally in the range of 4 to 6 storeys.

On December 11, 2014 City Council amended Policy No. 221 to permit mid-rise buildings with a maximum height of 9 storeys (Attachment 8). New development along St. Clair Avenue West will support an improved pedestrian environment with access to sunlight, sky views, *Open Space*, and a generous landscaped boulevard, and will limit the impact on the adjacent *Neighbourhood* areas. This is Council's most recent policy intent.

Zoning

The subject site is zoned R (Residential) under City-wide Zoning By-law No. 569-2013, as amended. This zoning permits residential units in detached, semi-detached, townhouse, duplex, triplex, fourplex and apartment buildings. The maximum permitted gross floor area is 2.0 times the lot area. The maximum permitted height is 14.0 metres. The required rear yard setback is 7.5 metres. The building must be contained within a 45 degree

angular plane projected over the lot from the required 7.5 metre rear yard, at an elevation of 10.5 metres above grade. The zoning map is included in Attachment 6.

Site Plan Control

The proposal is subject to Site Plan Control. The applicant has submitted an application concurrently with the Zoning By-law Amendment application.

Reasons for the Application

The proposal does not comply with Area Specific Policy No. 221 of the Official Plan (as adopted by City Council in 2002), areas of non-compliance include:

- The height of the building exceeds the maximum height of generally 4 to 6 storeys;

The proposal does not comply with Area Specific Policy No. 221 of the Official Plan (as amended by City Council on December 11, 2014), areas of non-compliance include:

- The height of the building exceeds the maximum height of 9 storeys;
- The building penetrates the rear, front, and side angular planes;
- The building does not maintain sunlight access on Glen Gould Park; and
- The building does not provide stepbacks at the 5th floor.

With respect to the Zoning By-law, the proposed development does not comply with certain standards, including height and density. The proposed density of 6.68 times the lot area exceeds the maximum total density of 2.0 times permitted by the Zoning By-law. At 15 storeys and 46.7 metres in height, the proposal exceeds the maximum 14 metre height limit permitted by the Zoning By-law.

COMMENTS

Application Submission

The following reports/studies were submitted with the application:

- Shadow Study, prepared by Bousfields Inc.;
- Arborist & Tree Preservation Report, prepared by MEP Design Landscape Architecture;
- Planning Rationale Report (including Community Services and Facilities Study), prepared by Bousfields Inc.;
- Traffic Impact Study, prepared by BA Group Transportation Consultants;
- Streetcar Vibration Analysis, prepared by Valcoustics Canada Ltd.;
- Site Servicing Report & Stormwater Management Implementation Report, Downstream Sanitary Sewer Analysis, prepared by GHD;
- Phase I Environmental Site Assessment, prepared by EXP;
- Phase II Environmental Site Assessment, prepared by EXP;
- Remedial Action Plan letter, prepared by EXP;

- Qualitative Pedestrian Wind Assessment, prepared by Gradient Wind Engineering Inc.;
- Design Stage Energy Modelling Report, prepared by Provident Energy Management Inc.;
- Toronto Green Development Standard Checklist, prepared by PEMI.

A Notification of Complete Application was issued on September 2, 2014.

Issues to be Resolved

Issues to be addressed include, but are not necessarily limited to:

- Height, massing and transition to the adjacent *Neighbourhood*;
- Privacy and Shadow impact on the adjacent *Neighbourhood*;
- Front lot line setback and impact on the St. Clair Avenue West streetscape;
- Impact on, and access to sunlight in, Glen Gould Park; and
- Adequacy of outdoor Amenity Space.

Height, Massing and Transition

The Built Form policies in Section 3.1.2 of the Official Plan require that new development create appropriate transitions in scale to neighbouring existing and planned buildings. As part of the Healthy Neighbourhoods policies in Section 2.3.1 of the Official Plan, development in *Apartment Neighbourhoods* will provide a gradual transition of scale and density through setbacks from adjacent *Neighbourhoods*.

Policy 3 in section 3.1.2 of the Official Plan requires that "new development will be massed and its exterior façade will be designed to fit harmoniously into its existing and/or planned context".

The existing context of this proposal is the *Apartment Neighbourhood* along St. Clair Avenue West, between Spadina Road and Glen Gould Park. It is a mid-rise neighbourhood with a mix of buildings ranging from 2-storey detached houses to 5-storey apartment buildings, with a few 7 and 8-storey apartment buildings and one 10-storey apartment building at Poplar Plains Road and St. Clair Avenue West. This neighbourhood context differs and is distinct from the tall building context further to the north and east on Avenue Road and St. Clair Avenue.

The proposed building does not fit harmoniously into the context of this mid-rise *Apartment Neighbourhood*. The area context of the proposal does not support the proposed increase in height.

Apartment Neighbourhood policy 2(a) states that new development is to locate and mass new buildings to provide transition between areas of different development intensity and scale, through means such as setbacks, and stepping down of heights towards lower-scale *Neighbourhoods*. The proposed building does not comply with the *Apartment* *Neighbourhoods* policies of the Official Plan. The building does not provide adequate transition to the adjacent low-rise *Neighbourhood*.

Area Specific Policy No. 221, as amended, provides more specific direction than the above policies of the Official Plan regarding the transition in height of buildings on this segment of St. Clair Avenue West to the low-scale *Neighbourhood* to the north. It requires new development to transition down in height, through the use of a 45 degree angular plane, to the adjacent *Neighbourhood* to the north. The proposed building significantly penetrates the angular plane required by Area Specific Policy No. 221.

The Healthy Neighbourhoods policies of the Official Plan require that development in neighbourhoods respect and reinforce the existing physical character of the neighbourhood.

Area Specific Policy No. 221, as adopted in 2002, established a height limit of 4 to 6 storeys on this segment of St. Clair Avenue West. The proposed building height of 15 storeys (46.7 metres, plus mechanical penthouse), is approximately triple this height limit, does not comply with this Official Plan policy, and is not supported by Planning staff.

Area Specific Policy No. 221, as amended in 2014, provides more clarity of the intent of the Official Plan and permits a maximum building height of up to 9 storeys, to achieve a mid-rise built form no taller than the width of the St. Clair Avenue West right-of-way. The maximum height in Area Specific Policy No. 221, as amended, is the result of detailed analysis of the area context, lot dimensions, shadowing, and impact on adjacent low-rise residential neighbourhoods. The proposed building height of 15 storeys significantly exceeds the maximum height in Area Specific Policy No. 221, as amended, and is not supported by Planning staff. A tall building is not appropriate development of the site.

In order to protect the mid-rise neighbourhood character of this portion of St. Clair Avenue West, and to maintain a consistent scale for pedestrians, Area Specific Policy No. 221, as amended, requires a 1.5 metre stepback above the 5th floor on the St. Clair Avenue West frontage. The proposed building needs to be revised to reflect the required stepback. The stepback is currently proposed above the 6th floor on the west portion of the building, and above the 13th floor on the east portion of the building.

The first 3 storeys of the proposed building have a setback of 1.2 m from the rear lot line. The Zoning By-law requires a 7.5 metre setback from the rear lot line. Planning staff are concerned that the setback of the proposed building to the adjacent low-rise *Neighbourhood* to the north is insufficient. The rear setback should be increased.

Privacy and Shadow

The *Apartment Neighbourhood* policies of the Official Plan require that new buildings limit shadow impacts on properties in adjacent lower-scale *Neighbourhoods*. The proposed building would have privacy and shadow impacts on the adjacent low-rise *Neighbourhood* to the north. The large 4th floor terrace is set back 1.2 metres from the adjacent low-rise residential property line which will create unacceptable privacy and overlook impacts. The proposed increase in height, lack of proper transition, and inadequate rear yard setback, will create an excessive shadow impact on the adjacent *Neighbourhood* to the north.

Front Lot Line Setback

The Built Form policies of the Official Plan require that new development will respect and reinforce the existing physical character of buildings, streetscapes and open space patterns. Area Specific Policy No. 221 further articulates this policy intent by requiring that new development be set back from the curb line of St. Clair Avenue West to provide ample space for tree planting, pedestrian clearway, street furniture and lighting, as well as for landscaped open space within the site. The proposed building has a minimal setback of 0.2 metres from the front lot line, and does not provide any landscaped open space within the setback. The building should provide a greater setback along St. Clair Avenue West to achieve the streetscape called for in Area Specific Policy No. 221.

The *Apartment Neighbourhoods* policies of the Official Plan require that new development frame the edge of streets with good proportion. The proposed building height of 15 storeys does not frame the street with good proportion. Area Specific Policy No. 221, as amended in 2014, further requires that no part of the building is located above an angular plane drawn from the abutting street lot line, commencing at a height of 24 metres above the street level, and then angling upwards at an angle of 45 degrees away from street over the site. The proposed development significantly penetrates the required angular plane negatively impacting the mid-rise character along this portion of St. Clair Avenue West.

Glen Gould Park

The Official Plan requires that new development will limit additional shadowing on neighbouring parks to preserve their utility. Planning staff have significant concerns with the massing and shadow impact of the proposed building on Glen Gould Park.

Glen Gould Park is located at the northwest corner of St. Clair Avenue West and Avenue Road and is immediately to the east of the site. The park is approximately 1,873 square metres in area, contains a playground, and is well treed. At the spring and fall equinox, the park is shadowed in the morning hours by tall buildings located at the southwest and southeast corners of St. Clair Avenue West and Avenue Road. In the afternoon the existing 4-storey medical office building at 200 St. Clair Avenue West casts a shadow over a portion of the park. The limited sunlight that is available during the late morning and afternoon hours should be preserved to maximize the utility of the park.

The *Apartment Neighbourhood* policies of the Official Plan require that new buildings frame the edge of parks with good proportion and maintain sunlight on adjacent parks. The proposed building does not frame the park with good proportion and does not maintain sunlight access in the park. Area Specific Policy No. 221 requires that there will be no new net shadow on Glen Gould Park between 10:00 AM and 4:00 PM. The proposed development would add significant shadow on the park during this time period, and have a considerable impact on the park.

The proposed building is set back 1.5 metres from the east lot line, which is the west boundary of Glen Gould Park, and proposes ground-related units with entrances facing the park. A greater setback from the park should be provided to preserve the utility of the park.

Amenity Space

A total of 260 square metres of outdoor amenity space is required by the Zoning By-law. The proposed development will provide 198 square metres of outdoor amenity space. The application should be revised to provide the required amount of outdoor amenity space.

The TGS Checklist has been submitted by the applicant and is currently under review by City staff for compliance with the Tier 1 performance measures.

Additional issues may be identified through the review of the application, agency comments and the community consultation process.

CONCLUSION

The proposal constitutes overdevelopment. This is a mid-rise building site based on the existing and amended policies of the Official Plan. A tall building is not appropriate.

The proposed building does not fit within its existing context and does not meet the policies regarding appropriate transition of built form in the Healthy Neighbourhoods, Built Form and *Apartment Neighbourhoods* sections of the Official Plan. It does not comply with the height limit of Policy No. 221 adopted in 2002.

The proposed building does not comply with Area Specific Policy No. 221, as amended in 2014, due to issues including its impacts on the adjacent low-rise *Neighbourhood*, the St. Clair Avenue streetscape, and the utility of Glenn Gould Park.

The proposal is not acceptable in its current form. Planning staff will require the proposal to be revised to address the issues raised above.

CONTACT

David Driedger, Planner Tel. No. 416-392-7613 Fax No. 416-392-1330 E-mail: ddriedg@toronto.ca

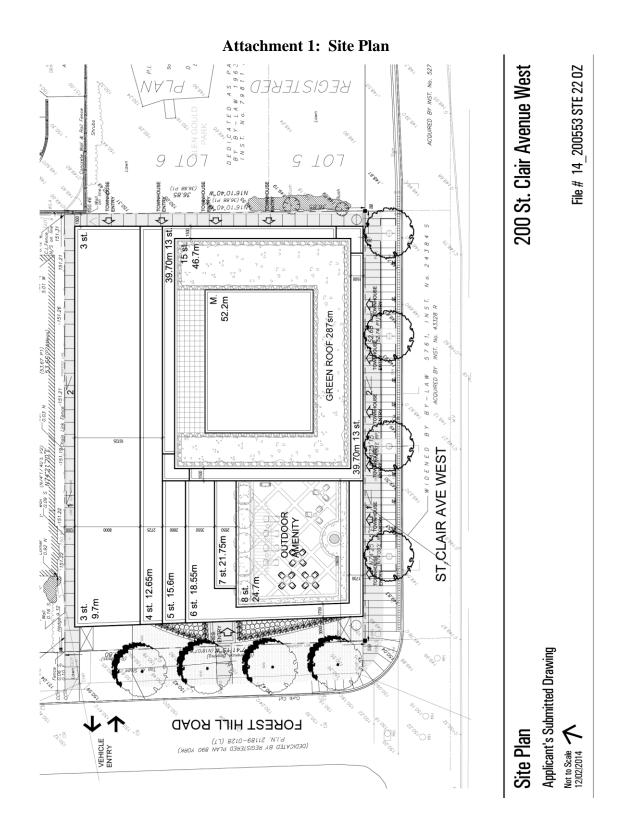
SIGNATURE

Gregg Lintern, MCIP, RPP Director, Community Planning Toronto and East York District

(P:\2014\Cluster B\pln\TEYCC\31574083073.doc) - ca


ATTACHMENTS

- Attachment 1:Site Plan/Subdivision PlanAttachment 2:South ElevationsAttachment 3:West ElevationsAttachment 4:East ElevationsAttachment 5:North ElevationsAttachment 6:Zoning
- Attachment 7: Official Plan
- Attachment 8: Area Specific Policy No. 221
- Attachment 9: Application Data Sheet



12

Attachment 2: South Elevation




South Elevation

Applicant's Submitted Drawing Not to Scale 12/02/2014

200 St. Clair Avenue West

File # 14 200553 STE 22 0Z

Attachment 3: West Elevation



West Elevation


Applicant's Submitted Drawing

Not to Scale 12/02/2014

200 St. Clair Avenue West

File # 14_200553 STE 22 0Z

Attachment 4: East Elevation



East Elevation

Applicant's Submitted Drawing Not to Scale 12/02/2014 200 St. Clair Avenue West

File # 14_200553 STE 22 0Z

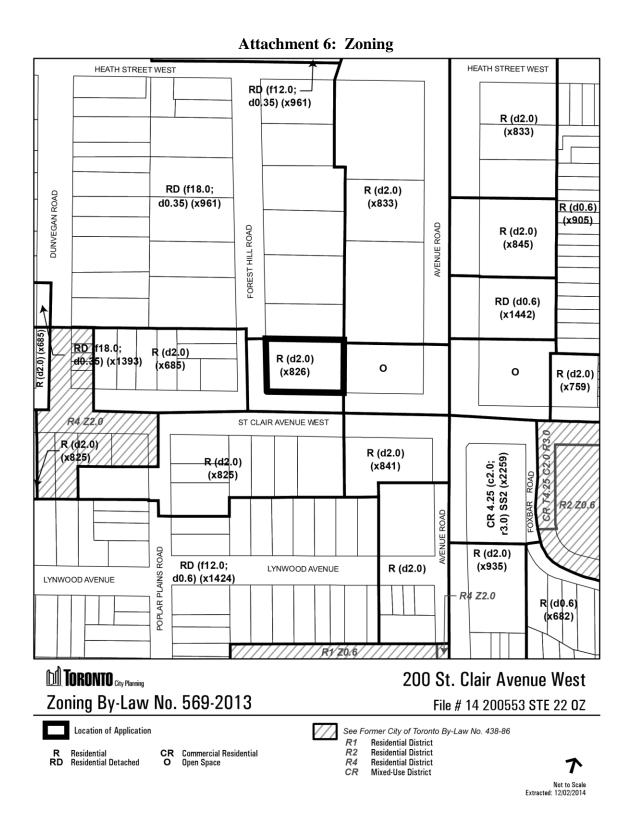
Attachment 5: North Elevation



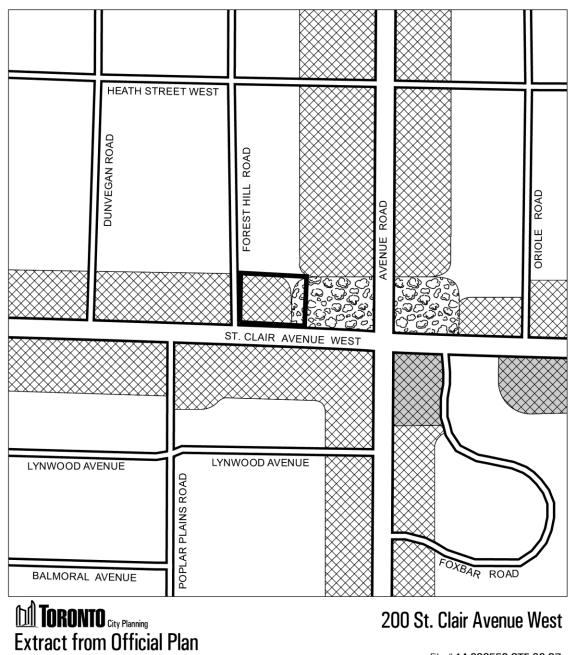
North Elevation

Applicant's Submitted Drawing Not to Scale 12/02/2014 200 St. Clair Avenue West

File # 14_200553 STE 22 0Z



Attachment 7: Official Plan



File # 14 200553 STE 22 OZ



Parks & C

Apartment Neighbourhoods
Mixed Use Areas



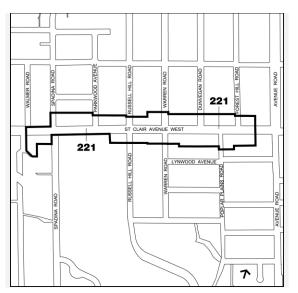


AMENDMENT NO. 279 TO THE OFFICIAL PLAN

AREA SPECIFIC POLICY 221

The Official Plan of the City of Toronto is amended as follows:

1. Chapter 7, Site and Area Specific Policy No. 221, St. Clair Avenue between West of Spadina Road and Avenue Road, is deleted and replaced by the following:



221. St Clair Avenue West between Walmer Road and Avenue Road

The intent of this Site and Area Specific Policy is to permit mid-rise buildings with a maximum height no greater than the width of the right-of-way of St. Clair Avenue West. New development along St. Clair Avenue West will support an improved pedestrian environment with access to sunlight, sky views, *Open Space*, and a generous landscaped boulevard, and will limit the impact on the adjacent *Neighbourhood* areas.

Built Form

1. A building will be permitted to a maximum height of 9 storeys, provided that it complies with the following:

- (a) A minimum of 5 hours of continuous sunlight must be achieved on the north sidewalk of St. Clair Avenue West from March 21 to September 21.
- (b) The building will have a maximum wall height facing streets of 5 storeys, above which the building must step back from the main building wall.
- (c) No part of the building is located above the angular plane drawn from the abutting street lot line, commencing at a height of 24 metres above the street level, and then angling upwards at an angle of 45 degrees away from street over the site.
- (d) No part of the building is located above the angular plane drawn from each lot line abutting a *Neighbourhoods* designation, commencing 7.5 metres from the lot line at a height of 10.5 metres, and then angling upwards at an angle of 45 degrees away from the lot line over the site.
- (e) The building will be well set back from the curb line of St. Clair Avenue West to provide ample space for tree planting, pedestrian clearway, street furniture and lighting, as well as for landscaped open space within the site.
- (f) The building will be set back along side streets to provide a transition to the front yard setback of adjacent residential properties.
- (g) The building will have a minimum separation of 5.5 metres from side walls containing windows of adjacent buildings. Greater separation may be required if the adjacent windows are primary windows.
- (h) The building façade will be articulated or "broken up" to limit expanses of uninterrupted facade.
- The building will preserve the existing sunlight access conditions such that it will cast no new net shadows on Glen Gould Park between 10:00 AM and 4:00 PM on September 21.
- (j) The mechanical penthouse and residential indoor and outdoor amenity space may be located on top of the 9th storey, provided that they are limited in size and comply with policies 1(a), 1(c), 1(d), and 1(i).

Community Benefits

2. The City may require any development proposal to be supported by a Community Services and Facilities Study in order to assist in setting priorities for community benefits in accordance with policies 4, 5, 6, and 7 of Section

5.1.1 of the Official Plan, although other priorities may also be secured, as appropriate, in the context of Area Specific Policy No. 221 and the policies of the Official Plan.

Exemptions

- 3. The lands subject to Site and Area Specific Policy 407, known municipally as 282 St Clair Avenue West, are exempt from the policies of Site and Area Specific Policy No. 221 (OMB case number PL130636, decision number 20140028).
- 4. The lands known municipally as 213-223 St Clair Avenue West are exempt from the policies of Site and Area Specific Policy No. 221 (OMB case number PL130627, decision number 20140003).
- 2. Chapter 7, Map 28, Site and Area Specific Policies, is revised to amend the boundary of Site and Area Specific Policy No. 221 as shown on the map above as Site and Area Specific Policy No. 221.

Application Type			ent 9: Application Data Sheet mendment & Application Number					: 14 200553 STE 22 OZ				
		Rezoning										
Details		Rezoning, Standard Application Da				cation Dat	te: August 1, 2014					
Municipal Address:	200 ST	CLAIR .	IR AVE W									
Location Description:	847E LO	E LOT 3 PT LOT 4 **GRID S2206										
roject Description: To allow for a Official Plan Amendment and the Rezoning of the subject lands to allow for the construction of a 15 storey building containing 130 residential units and 152 below grade parking spaces of which 139 parking spaces are for residents and 13 parking spaces are for visitors.										dential units		
Applicant:	Agent:		Architect:				Owner:					
200 ST CLAIR HOLDCO LTD., 55 St. Clair Avenue West, Suite 408, Toronto ON M4V 2Y7	200 ST CLAIR HOLDCO LTD., 55 St. Clair Avenue West, Suite 408, Toronto ON M4V 2Y7			Page + Steele, IBI Group Architects, 95 St. Clair Avenue West, Toronto ON M4V 1N6				200 ST CLAIR HOLDCO LTD., 55 St. Clair Avenue West, Suite 408, Toronto ON M4V 2Y7				
PLANNING CONTROLS												
Official Plan Designation:	Official Plan Designation: Apartment N			ghbourhood Site Specific Provis			ion:	Area	ific Policy 221			
Zoning: R4 Z2.0			Historical Status:			Status:			-	·		
Height Limit (m):	14	14			Site Plan Control Area:			Y				
PROJECT INFORMATIC	DN											
Site Area (sq. m):		1961		Heig	t:	Storeys:		15				
Frontage (m):	52.68		Metres:									
Depth (m):	36.85											
Total Ground Floor Area (so	ı. m):								Tota	ıl		
Total Residential GFA (sq. 1					Parking Space				es: 152			
Total Non-Residential GFA						Loading Docks 1						
Total GFA (sq. m):	-	13100										
Lot Coverage Ratio (%):												
Floor Space Index:		6.68										
DWELLING UNITS			FLOOR A	REA B	REA	KDOWN	(upor	ı proj	ect co	ompletion)		
Tenure Type:	Condo						Abov	e Gr	ade	Below Grade		
Rooms:	0		Residential GFA (sq.		ą. m):	n): 1		3100		0		
Bachelor:	elor: 0		Retail GFA (sq. m):				0			0		
1 Bedroom:	46		Office GFA	(sq. m):			0			0		
2 Bedroom:	84		Industrial GI	ndustrial GFA (sq. m):						0		
3 + Bedroom:	0		Institutional/	nal/Other GFA (sq. m):			0	0		0		
Total Units:	0											
CONTACT: PLANNE TELEPH			David Drieda 16-392-7613		nner							